Paths and Byways in Swanton Morley



Swanton Morley is located in the heart of the Norfolk countryside and as such offers plenty of opportunities to walk, cycle and ride on quiet country lanes and across a good network of paths. The 12-mile Wensum Way passes through the village which itself connects to longer distance routes, the Nar Valley Way at Gressenhall and the Marriott's Way at Lenwade. In addition to the public footpaths, bridleways and byways there are also a number of permissive paths where agreement has been made with local landowners to allow public access.

- Please use the paths considerately
- If you have a dog please keep it under control and clear up any mess
- Please also follow the countryside code

Harkers lane/Green lane is a restricted byway and can be used by walkers, cyclists and on horseriders

Links to information about longer distance paths

Wensum Way

https://www.norfolk.gov.uk/out-and-about-in-norfolk/norfolk-trails/long-distance-trails/wensum-way

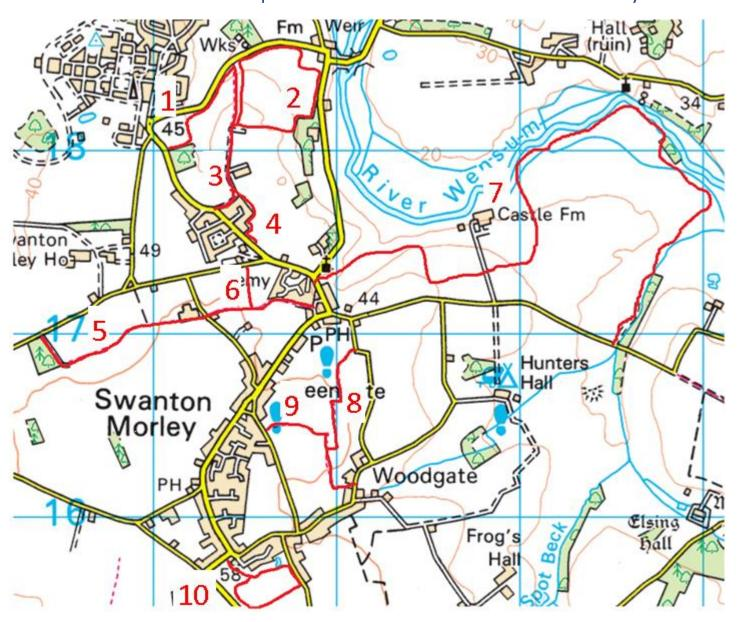
Nar Valley Way

https://www.norfolk.gov.uk/out-and-about-in-norfolk/norfolk-trails/long-distance-trails/nar-valley-way

Marriott's Way

https://www.norfolk.gov.uk/out-and-about-in-norfolk/norfolk-trails/long-distance-trails/marriotts-way/about-marriotts-way

Overview Map of Walks in Swanton Morley



Index

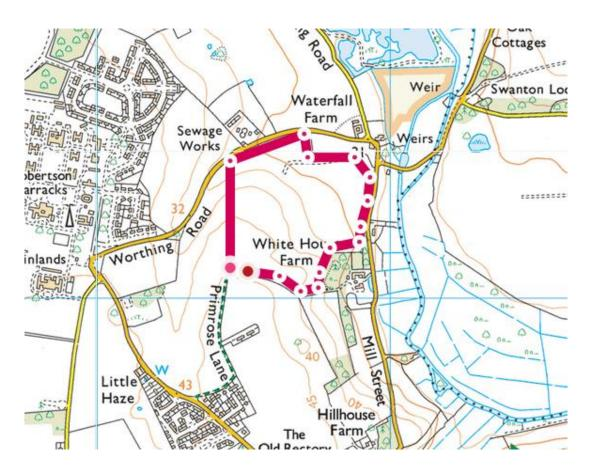
Walk 1: Worthing Road	3
Walk 2: Wensum Valley Views	4
Walk 3: Primrose Hill	5
Walk 4: Rectory Road to Primrose Hill	6
Walk 5: Green Lane and Harkers Lane	7
Walk 6: Hoe Road East to Harkers Lane	8
Walk 7: Wensum Way	9
Walk 8: Pye's Lane to Woodgate	10
Walk 9: Woodgate Lane to Walk 8	11
Walk 10: Lincoln House	12

Walk 1 Worthing Road



A short walk of 0.66 km on a permissive path by the woods near Robertson Barracks

Walk 2 Wensum Valley Views



A walk of 1.7 km on a permissive path with lovely views across the Wensum valley

Walk 3

Primrose Hill



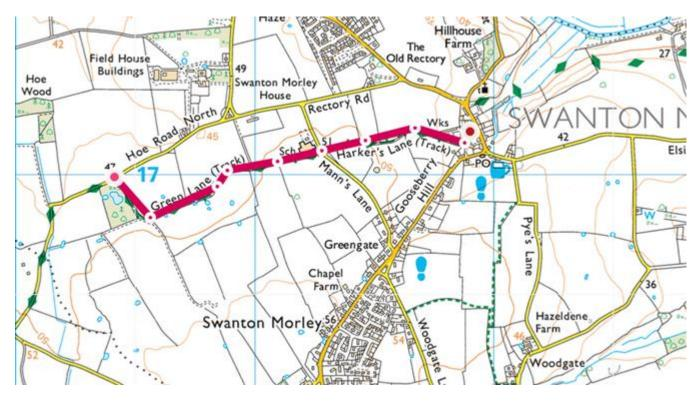
A walk of 1 km along the public footpath on Primrose Hill

Walk 4
Rectory Road to Primrose Hill



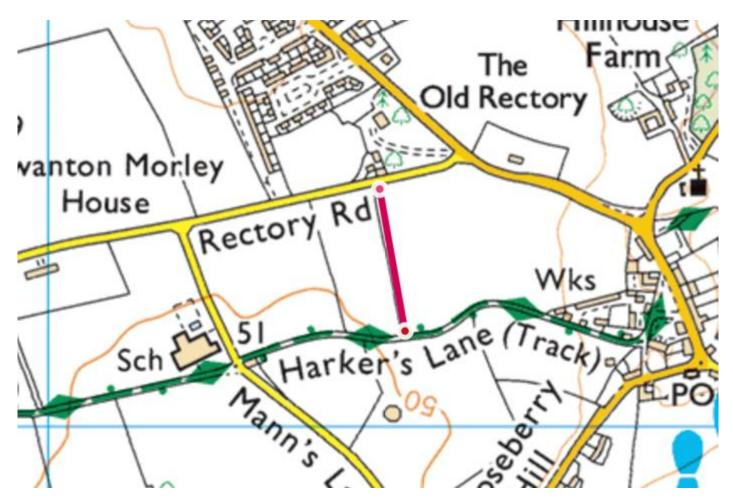
A new walk of 0.3 km along a permissive path from Rectory road round the back of Primrose Square, joining the public footpath on Primrose Hill

Walk 5 Green Lane and Harkers Lane



A walk of 1.7 km along the restricted byways of Green Lane and Harkers Lane

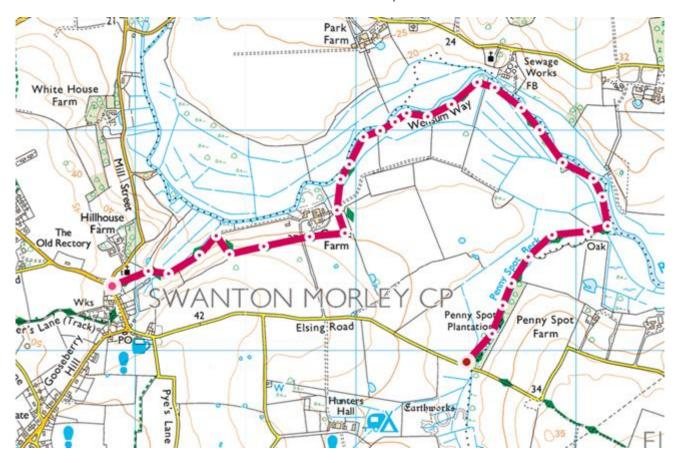
Walk 6
Hoe Road East to Harkers Lane



A short walk of 0.2 km along a permissive path linking Hoe road east and Harkers Lane

Walk 7

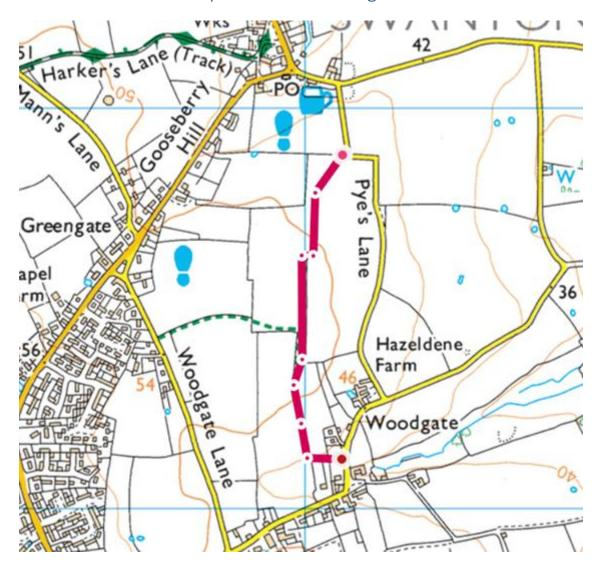
Wensum Way



A longer walk of 4.2 km along a permissive path starting at All Saints Church, past Castle farm and ending at Pennyspot Plantation on the Elsing road

Please be aware that there may be cattle roaming on this walk and dogs should be kept on leads

Walk 8
Pye's Lane to Woodgate



A walk of 0.9 Km along a public footpath from Pye's Lane to Woodgate

Walk 9
Woodgate Lane to Walk 8



A walk of 0.4 Km along a public footpath from Woodgate Lane and joining Walk 8

Walk 10

Lincoln House



A walk of 1.2 Km along a permissive path around the field behind Lincoln House